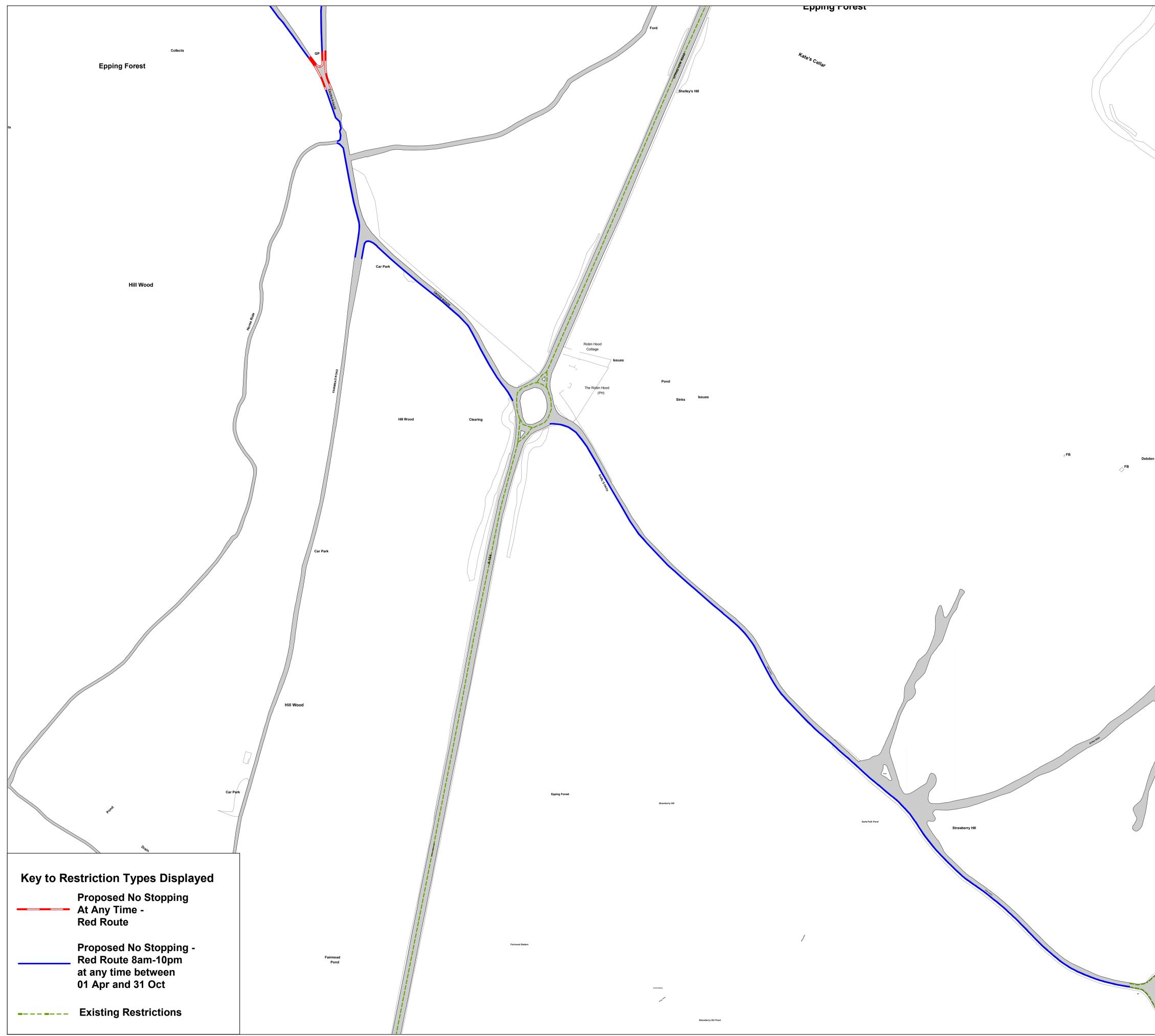
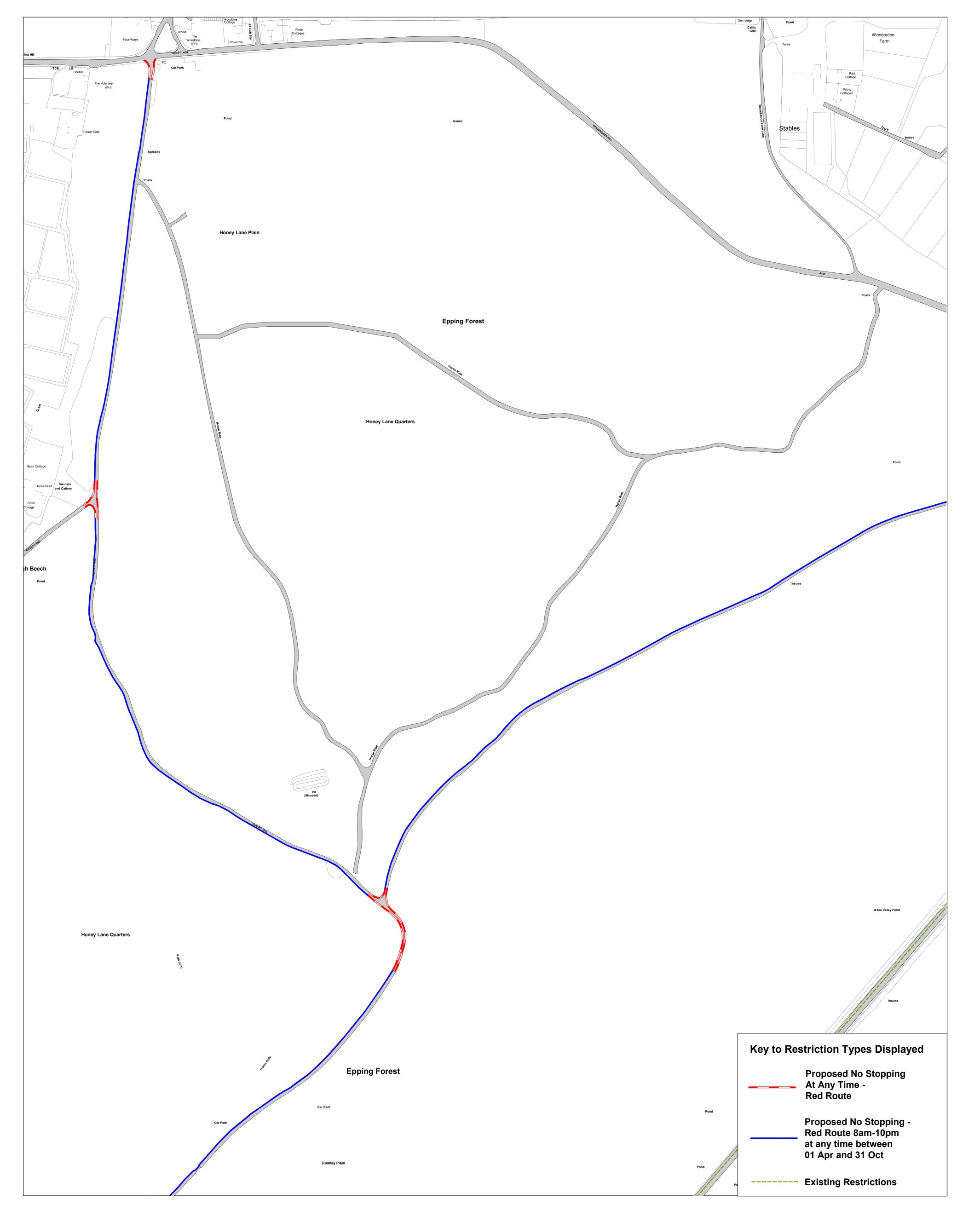


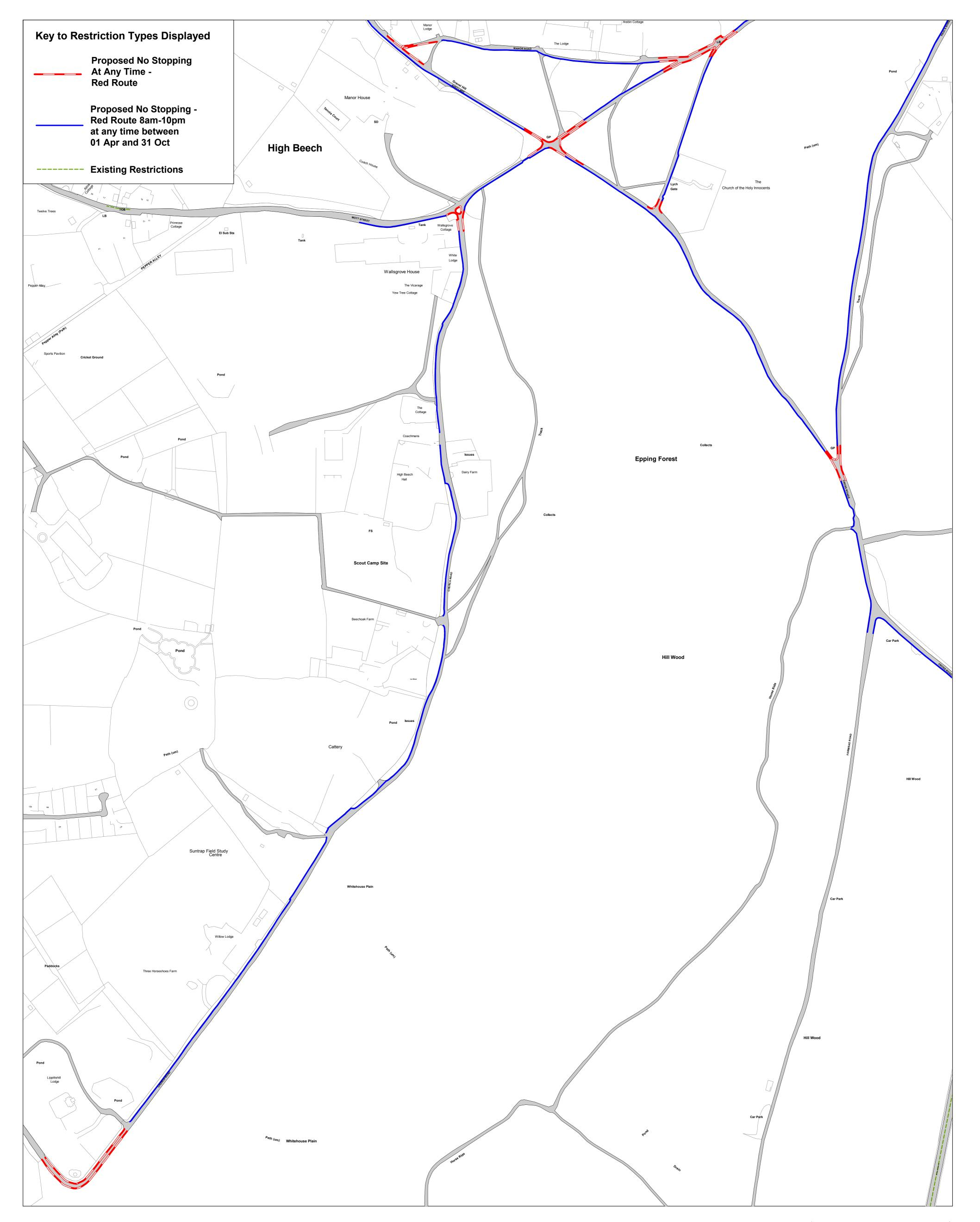
Essex County Council	Epping Forest Red Route (2) v3	This map is reproduced from Ordnance Survey material with the permission of Ordnance Survey on	SCALE	1 : 2000 @ A1
		behalf of the Controller of Her Majesty's Stationery Office © Crown Copyright. Unauthorised	DATE	14/03/2022
		reproduction infringes Crown copyright and may lead to prosecution or civil proceedings. Essex County Council	DRAWING No.	2022_EFDC_RR_2 v3
		Licence No: LA 077070 2022	DRAWN BY	вом



Fort			
bebden Slade	This map is reproduced from Ordnance Survey material with the permission of Ordnance Survey on behalf of the Controller of Her Majesty's Stationery Office © Crown Copyright. Unauthorised reproduction infringes Crown copyright and may lead to prosecution or civil proceedings. Essex County Council Licence No: LA 077070 2022		
Drein		N L Essex County Council	
I ro	DRAWING TITLE Epping Forest Red Route (3) v2		
	SCALE	1 : 2000 @ A1	
	DATE	28/02/2022	
and the second se	DRAWING No.	2022_EFDC_RR_3 v2	
	DRAWN BY	ВОМ	



Essex County Council	Epping Forest Red Route (4) v2	This map is reproduced from Ordnance Survey material with the permission of Ordnance Survey on	SCALE	1 : 2000 @ A1
		behalf of the Controller of Her Majesty's Stationery Office © Crown Copyright. Unauthorised	DATE	28/02/2022
	N	reproduction infringes Crown copyright and may lead to prosecution or civil proceedings. Essex County Council	DRAWING No.	2022_EFDC_RR_4 v2
		Licence No: LA 077070 2022	DRAWN BY	ВОМ



Essex County Council	Epping Forest Red Route (5) v2	This map is reproduced from Ordnance Survey material with the permission of Ordnance Survey on	SCALE	1 : 2000 @ A1
		behalf of the Controller of Her Majesty's Stationery Office © Crown Copyright. Unauthorised	DATE	28/02/2022
		reproduction infringes Crown copyright and may lead to prosecution or civil proceedings. Essex County Council	DRAWING No.	2022_EFDC_RR_5 v2
		Licence No: LA 077070 2022	DRAWN BY	ВОМ